

Using Smart mobile Applications for extracting real-time transit information

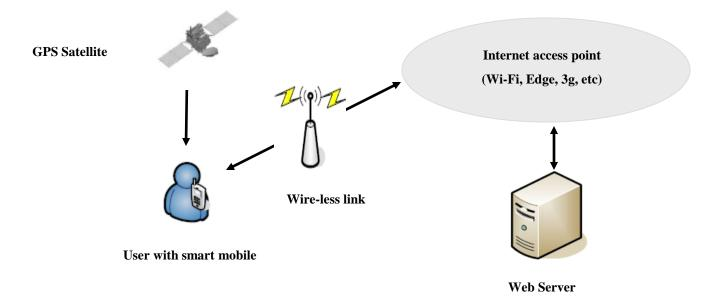
Bashir Shalaik, Ricky Jacob and Adam Winstanley Department of Computer Science, National University of Ireland Maynooth Ireland

E-mail:bsalaik@cs.nuim.ie



Introduction and Background

• Smart mobile devices have the ability to browse the internet and obtain information and services based on their location



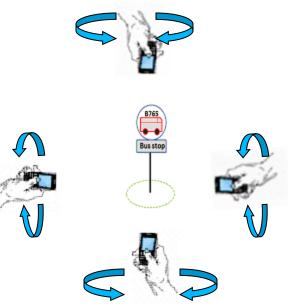
• These devices are equipped with GPS receivers and other sensors, like the accelerometer and the digital compass



Introduction and Background ...

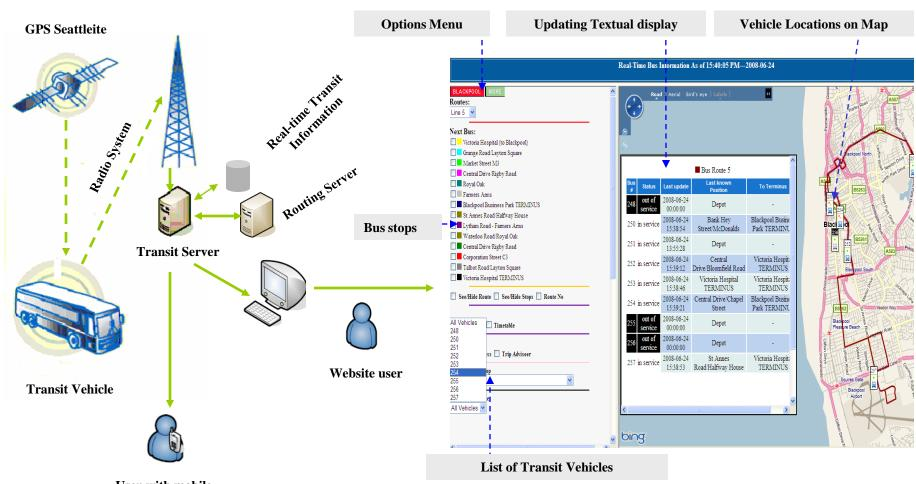
• Users who have smart mobile device can receive realtime transit information such as bus arrival/Departure times.

• The integration of small sensors like GPS and the digital compass provides orientation aware in addition to the traditional location based systems





Our Real-time Bus Tracking System



User with mobile

Real-time Bus Tracking System's Architecture

Public user interface of real-time bus tracking system



We Provide Several Different Tools for Services Management

Real-Time Bus Tracking:

lastupdate: 19:45:14

Locat

albot Roa

Location

ictoria Hospital (to

range Road/St Walb

Frange Road/Torsway

Frange Road/Kingscote

range Road/Layton

Calbot Road/Layton

albot Road/Devonshire

albot Road/Greashill

albot Road/Buchanna

Calbot Road T3

larket Street M3

treet/McDonalds

ronation Street/Vance

entral Drive/Chapel St

entral Drive/Gymna:

ntral Drive/Rigby Ro

Bank Hey

cknool

St Walburgas Road/Riversway

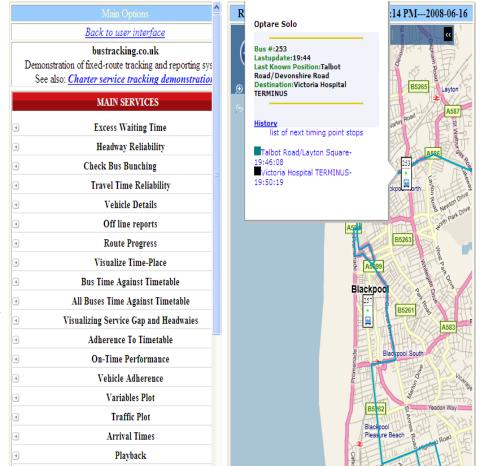
venue

load

quare 'albot Road/Rossal Roa

With real-time bus tracking, operators can:

- Detect any poor service phenomena such as vehicle- bunching or time-table adherence deviation.
- Provide better operation support.
- Provide customers with real-time service information.



Sandula Adhavanaa Mantving Timatahla Visualiza

Transit's operator interface of real-time bus tracking system



Adherence to the published timetable is shown through colour coding i.e. green for On-time buses, red for late buses and black for temporary out of services buses.

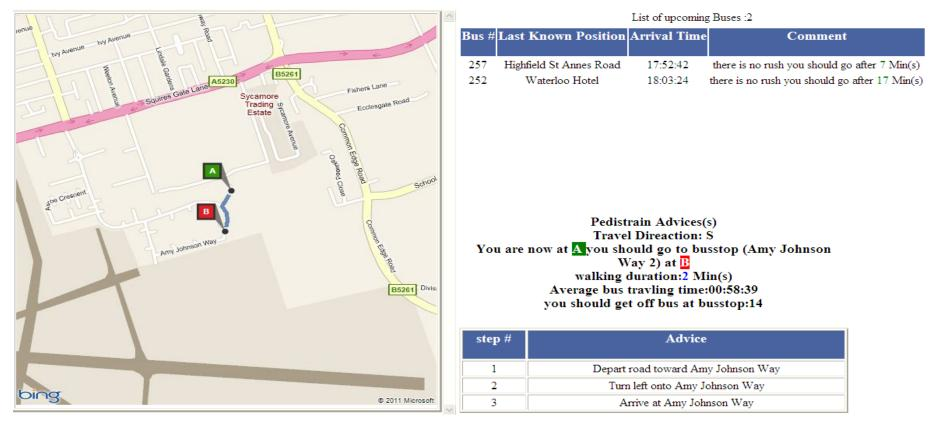
Victoria Hospital (to Blackpool) Cuande Koad/Riverswah Cuande Koad/Lorsw ah Walburgas Road Cuande Koad/Lorsw ah Wand Cuande Koad/Lorsw ah Walburgas Road Cuande Koad/Lorsw ah Wand Cuande Koad/Lorsw ah Wand Cuand Cuande Koad/Lorsw ah Wand Cu	Talpot Koad/Lower Talpot Koad/Rosal Road Talpot Koad/Creashil Talpot Koad/Creashil	-Waterloo Koreet Central Drive/Chapel Street Central Drive/Brownasium Central Drive/Chapel Street Central Drive/Brownasium Central Drive/Brownasium Central Drive/Brownes Central Drive/Brownes Central Drive/Brownes Central Drive/Brownes Central Drive/Brownes Central Drive/Brownes Central Drive/Brownes Central Drive/Brownes Materloo Hotel Materloo Hotel	13 Highlield Koaq/ Kuightspridge Avenue 13 Highlield Koaq/ Amolg School 14 Highlield Koaq/ Amolg School 15 Image: State of the state of t
 Victoria St Walburgas Grange Road Grange Road Grange Road Grange Road 	 Talbot Road/La Talbot Road/Ro Talbot Road/Gr Talbot Road/Bu Talbot Road/Bu Talbot Road T3 Bank Hey Street 	Central Drive/C Central Drive/C Central Drive/C Central Drive/C Materloo Hotel	 Lytham Road Lytham Road Lytham Road Lytham Road Lytham Road Highfield Roa Highfield Roa Highfield Roa

Operator Specific Display



Example: Enhancing Trip Planning including Walking Direction/Advices

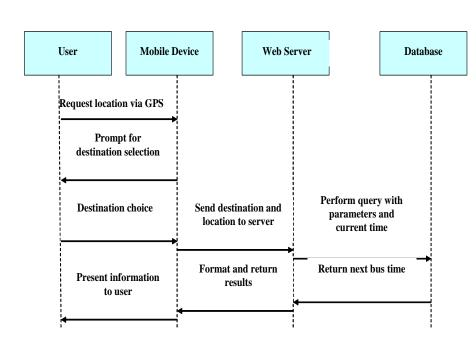
Trip Advisor Current Tme:17:45:04				
From: 🗧 Blackpool Tower 🔽	To: 📮 Blackpool Airport 💌			
submit				



Trip Planning Service



Workflow Model for accessing real-time transit information

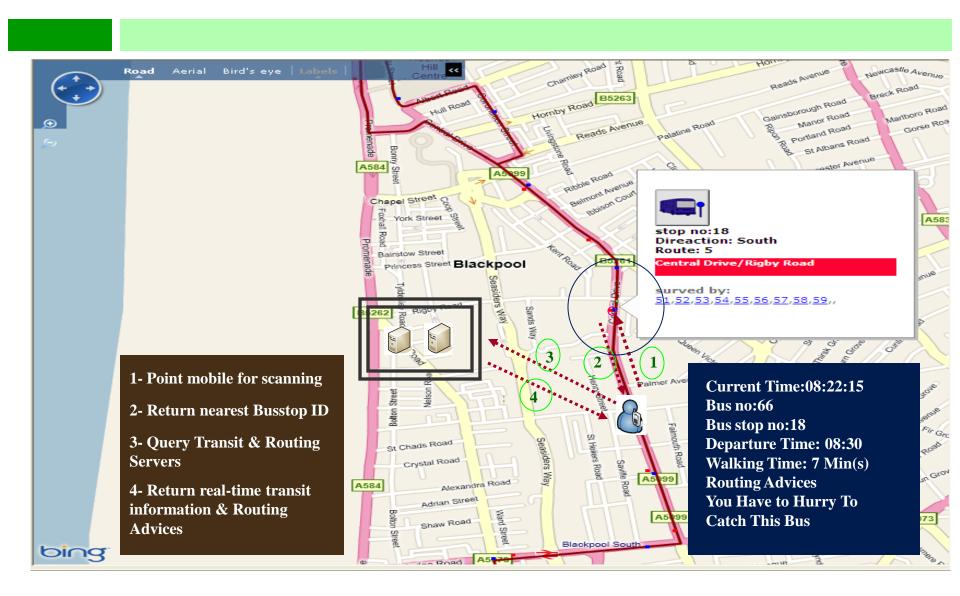






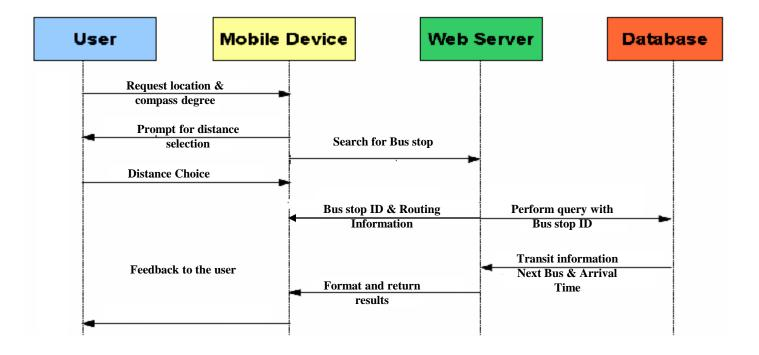


Integration of real-time bus data with 'point-to-query' transit information system





Workflow Model for Integration of point to query



The flow of information across the four parts of the system.



Conclusion and Future work

- Smart mobile devices can provide orintation based services for passengers using public transport
- Instead of using websites, this prototype focuses on accessing transit information through mobile devices
- This can be useful when the user is particularly new to the area and is unsure which bus stop he/she should be at to catch the right bus.
- To demonstrate the success and use of such an application in the real-world, extensive user trials need to be carried out with a wide range of participants.





Thank you for your attention!